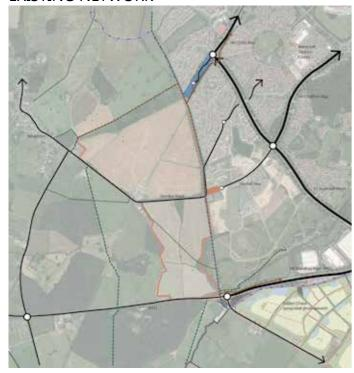
SHENLEY PARK Annex 5 Connectivity Scenarios - Emerging Thinking

September 2022



Shenley Park - Potential Connectivity Scenarios

EXISTING NETWORK

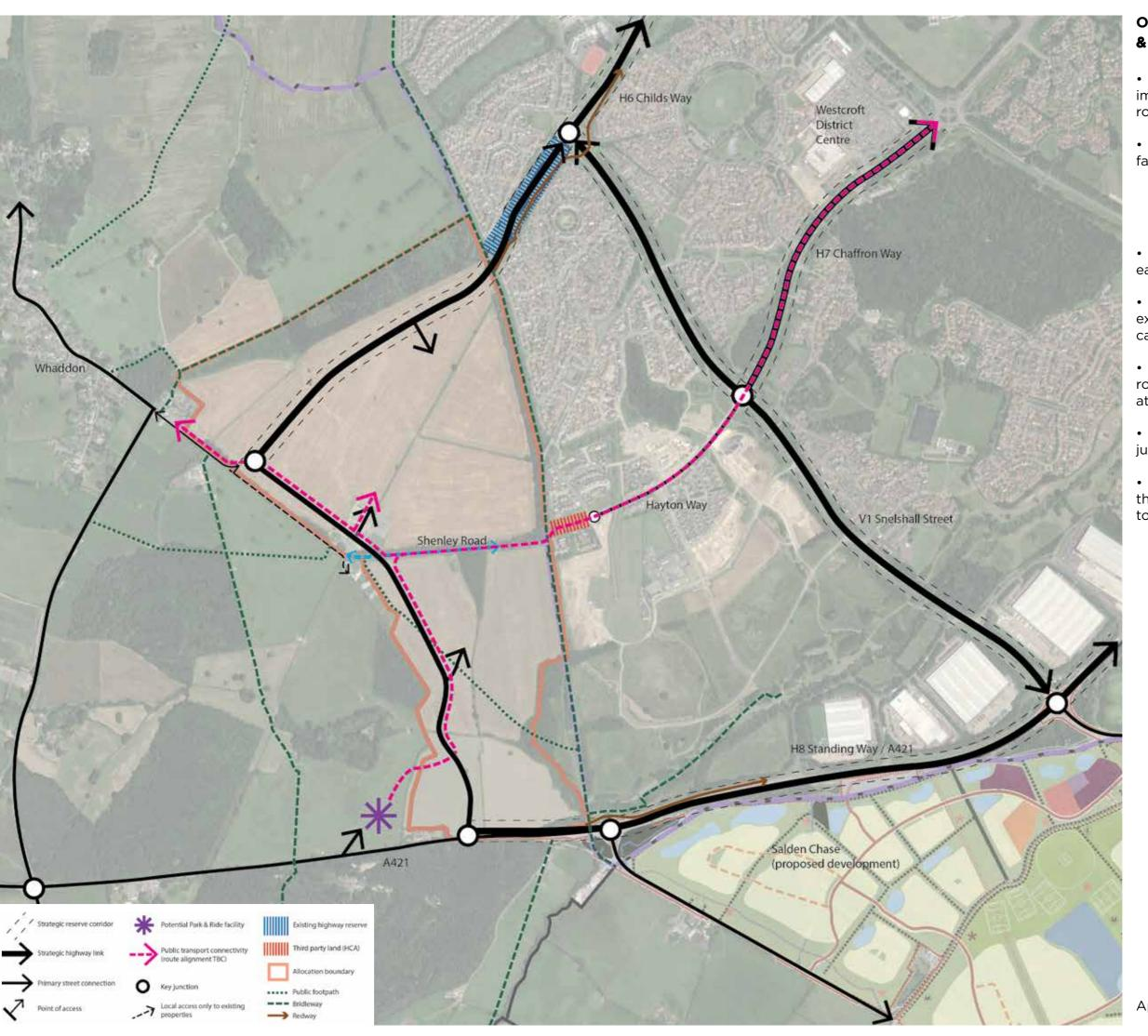




H6 Childs Way Westcroft District Centre H7 Chaffron Way Whaddon Hayton Way V1 Snelshall Street Shenley Road H8 Standing Way / A421 Salden Chase A421 (proposed development) Potential Park & Ride facility Existing highway reserve Third party land (HCA) **** Public footpath

STRATEGIC LINK OPTION

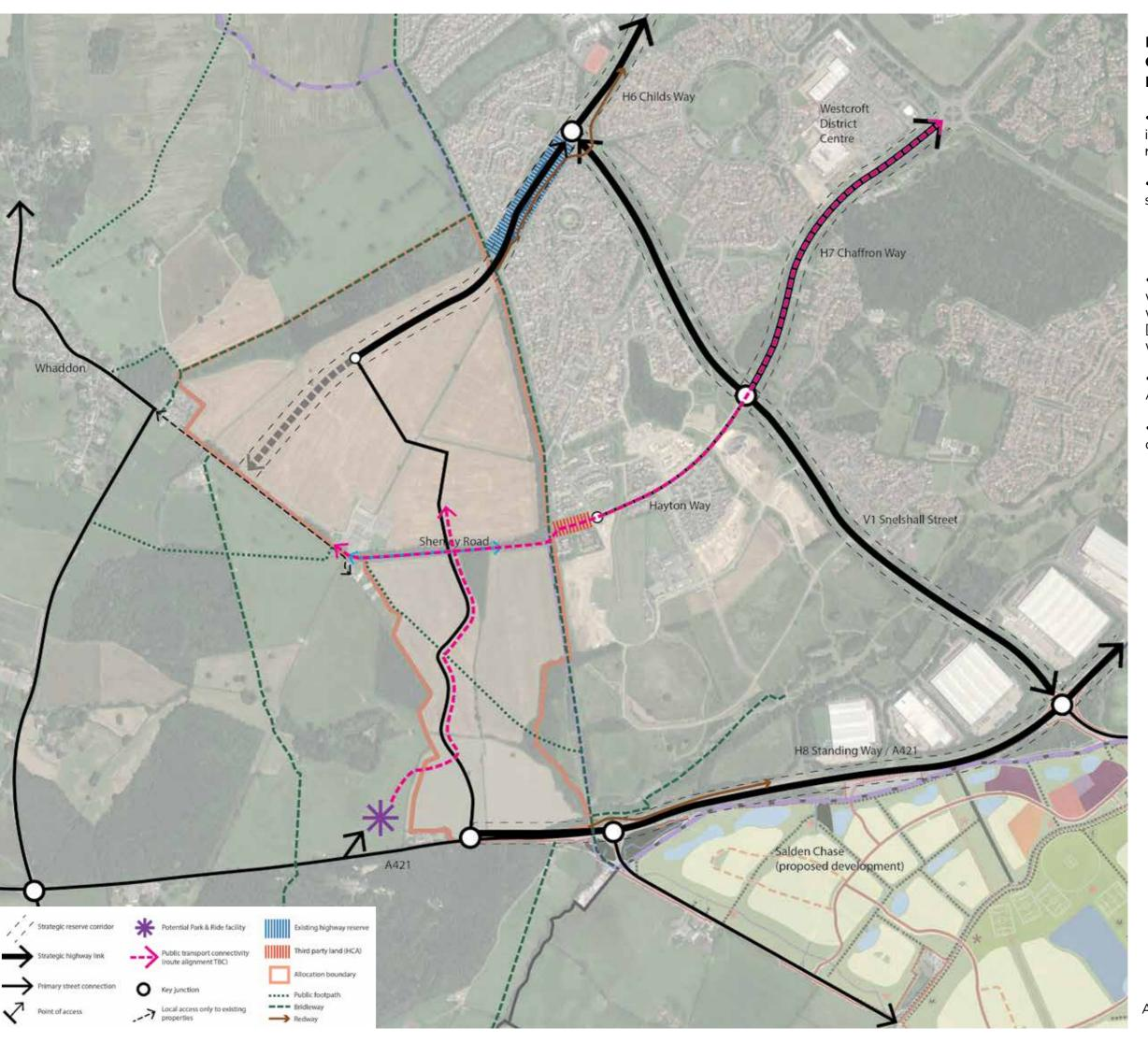
- Ability to accommodate A421 improvements west of Bottledump roundabout
- P&R PT link into site safeguarded/ facilitated
- Conversion of H6 to grid standard east of site to Whitney Roundabout H6/V1)
- H6 grid road extension around periphery of site linking H6 to A421 (60m reserve, 60mph, high capacity, grade separated crossings)
- Access into development areas via limited no. of T junctions (as per adjacent grid squares)
- PT priority along link road and/or through site via downgraded Shenley Road to H7



OUTER ROUTE WITH STRATEGIC LINK & CORRIDOR TO NORTH

- Ability to accommodate A421 improvements west of Bottledump roundabout
- P&R PT link into site safeguarded/ facilitated
- Conversion of H6 to grid standard east of site to Whitney Roundabout H6/V1)
- H6 grid road extension along northern extent of the site (60m reserve, 60mph, high capacity)
- North-south peripheral link 'outer ring road (cf. NW Bicester), 40m corridor width, at-grade crossings/light controlled jcns
- Access into site via limited no. of T junctions
- PT priority along link road and/or through site via downgraded Shenley Road to H7





INNER STREET WITH GRID CONNECTION & RESERVE TO NORTH

- Ability to accommodate A421 improvements west of Bottledump roundabout
- P&R PT link into site safeguarded/facilitated
- H6 corridor extended west into site, with safeguarded strategic reserve corridor west of junction with internal primary street [NB Flex around nature of the highway within the grid corridor]
- Internal primary street connection A421 to H6 extension, through development
- PT priority through site via downgraded Shenley Road to H7

H6 Childs Way Westcroft District Centre H7 Chaffron Way Whaddon Hayton Way V1 Snelshall Street H8 Standing Way / A421 Salden Chase A421 (proposed development) Potential Park & Ride facility Existing highway reserve Third party land (HCA)

INNER STREET (NO GRID RESERVE/EXTENSION)

- Ability to accommodate A421 improvements west of Bottledump roundabout
- P&R PT link into site safeguarded/ facilitated
- No grid extension; continuation of primary street connection from H6 Whitney Roundabout west into site.
- Internal primary street connection through development to A421
- PT priority along primary street and via downgraded Shenley Road to H7

H6 Childs Way Westcroft District Centre H7 Chaffron Way Whaddon Hayton Way V1 Snelshall Street H8 Standing Way / A421 Salden Chase A421 (proposed development) Potential Park & Ride facility Existing highway reserve Third party land (HCA) **** Public footpath

SEVERED INNER STREET - PUBLIC TRANSPORT-ONLY CONNECTION ACROSS SHENLEY ROAD

- Ability to accommodate A421 improvements west of Bottledump roundabout
- P&R and priority PT link into and through site prioritised and delivered
- No grid extension; continuation of primary street connection from H6 Whitney Roundabout west into site to serve development north of Shenley Road.
- Internal primary street connection from A421 to serve development south of Shenley Road
- PT priority along primary street and via downgraded Shenley Road to H7

Outer Link Scenario

Potential Connectivity to Whaddon village

Primary Shenley Park vehicular link
Vehicular connectivity
Local access only
Public transport



NO CONNECTIVITY TO WHADDON



DIRECT CONNECTIVITY TO WHADDON

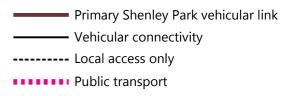


INDIRECT CONNECTIVITY TO WHADDON



Inner Street Scenario

Potential Connectivity to Whaddon village





NO CONNECTIVITY TO WHADDON



INDIRECT CONNECTIVITY TO WHADDON

